# A Perspective of Agriculture Sector Involvement in Asian GHG Inventory beyond 2013

Toshiaki Ohkura
Natural Resources Inventory Center
National Institute for Agro-Environmental Sciences

#### Soil Carbon in Arable Land

Lesson from National Soil Monitoring Project

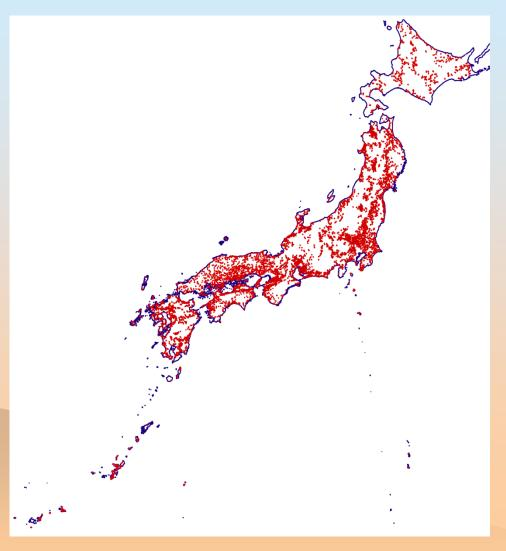
in Japan

- Soil Fertility Improvement Act
- Organic Agriculture Act
- Sustainable Agriculture Act

Soil Carbon as an indicator of agricultural land management (OECD)



# Soil Monitoring (Longitudinal)



About 20,000 sites

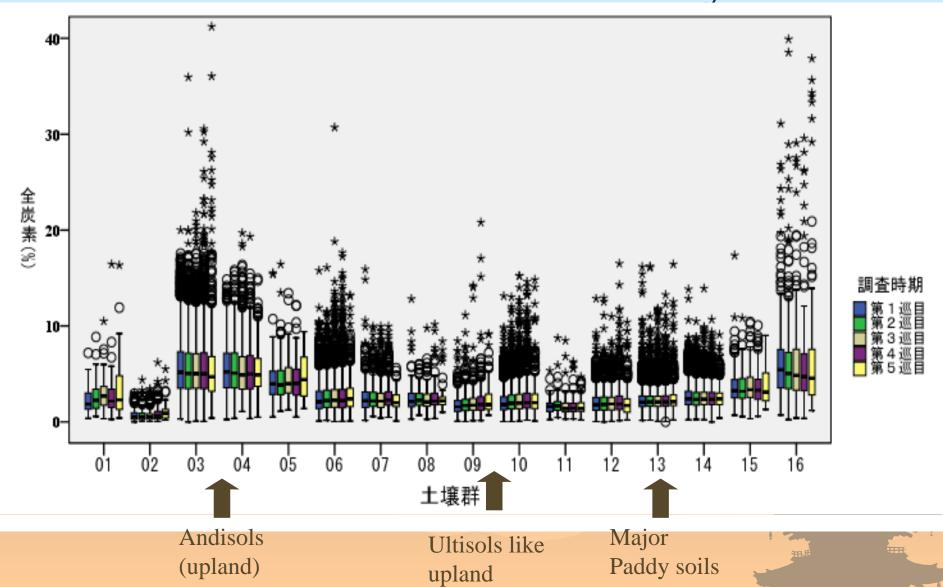
1st to 4th period survey

About 5,000 sites

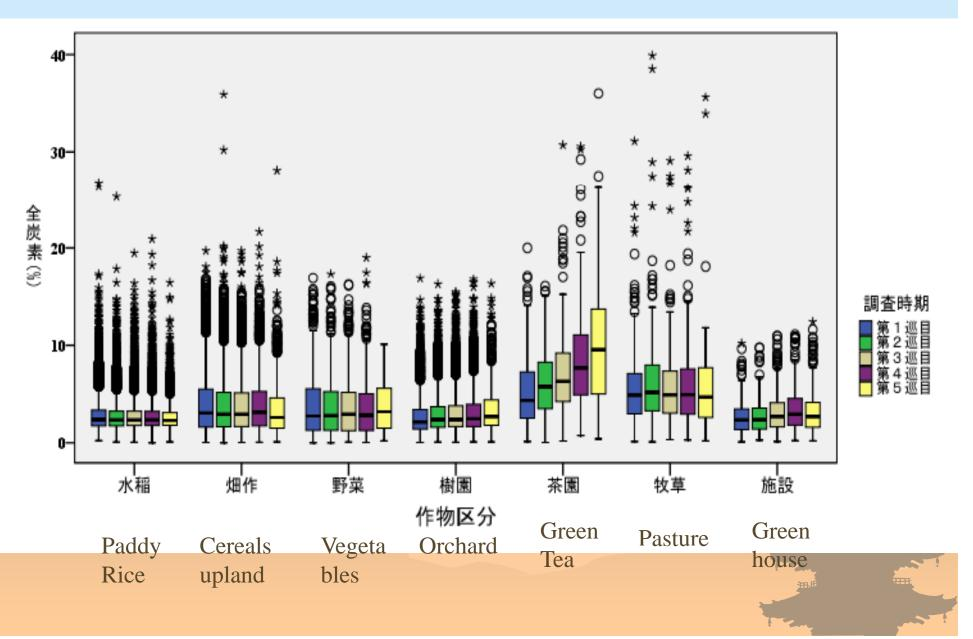
5<sup>th</sup> period survey

Total Agricultural Land Area is about 5 million ha

## Variations in SC over 20 years



#### Same Data Analysis by Crop Type



### Facts and Fallibilism in Science

- Setting Base Year (ex. 1990)
- Justification of Base Period (ex. 20years)
- Inventory Status and Data Availability in Asian Countries
- Public Consensus for Accelerating Soil Carbon
   Sequestration in Arable land regarding
   Multifunctionality of Agriculture